

Principal Dr. Bal Kamble

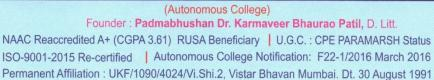
M.A., M. Phil., Ph.D.



### **DHANANJAYRAO GADGIL COLLEGE OF COMMERCE, SATARA**

NAAC Reaccredited A+ (CGPA 3.61) RUSA Beneficiary U.G.C.: CPE PARAMARSH Status ISO-9001-2015 Re-certified | Autonomous College Notification: F22-1/2016 March 2016

Estd: June 1971 Jr. College Index No.: 21.10.002 UDIAS No. 27311026506



#### CRITERIA 4 – INFRASTRUCTURE AND LEARNING RESOURCES

#### 4.1.2 Physical Facilities

#### Geo-tagged Pictures for Cultural Activities, Yoga and Meditation, Game and Sport. Gymnasium, Auditorium

#### **INDEX**

Sr. No.	Particulars	Page No
1	Facilities for Cultural Activities	322
2	Facilities for Yoga and Meditation	23-27
3	Facilities for Game and Sport	
	Indoor Games	28-40
	Outdoor Games	41-42
4	Gymnasium	43-47
5	Auditorium	48-55



Dhananjayrao Gadgil College of Commerce, Satara

# FACILITY FOR CULTURAL ACTIVITIES

### FACILITY FOR CULTURAL ACTIVITY WIRELESS SPEAKER AND PUBLIC ADDRESS SYSTEM





### **HARMONIUM**





### **TABLA**



415001, India

Latitude 17.68490818°

Local 11:26:10 AM GMT 05:56:10 AM

Longitude 74.01415863°

Altitude 12.71 meters Thursday, 13.10.2022

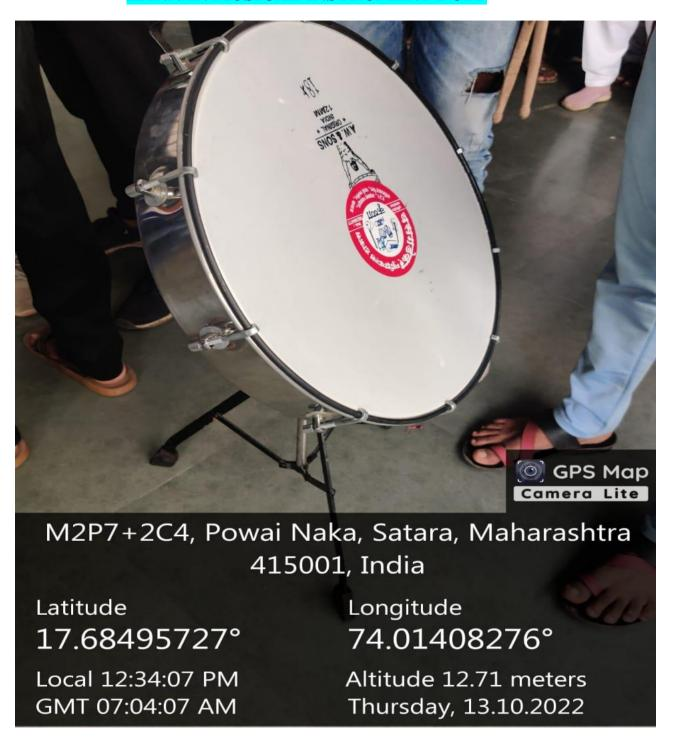


### DOLAKI AND JHILKA






### KANNAN MUSICAL INSTRUMENT DUFF





### **MUSICAL BELL**





### **GIITAR**



M2P7+2C4, Powai Naka, Satara, Maharashtra 415001, India

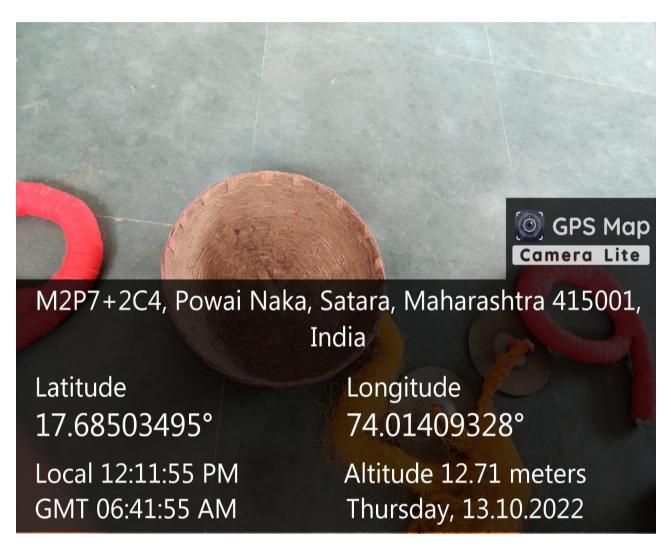
Latitude Longitude

17.68494384° 74.01407974°

Local 12:35:43 PM Altitude 12.71 meters GMT 07:05:43 AM Thursday, 13.10.2022



### **DRAPERY**





### FACILITY FOR PRACTICE CULTURAL ACTICITY





### FACILITY FOR PRACTICE CULTURAL ACTICITY



M2P7+2C4, Powai Naka, Satara, Maharashtra 415001, India

Latitude Longitude

17.68506476° 74.01415015°

Local 12:32:18 PM Altitude 12.71 meters GMT 07:02:18 AM Thursday, 13.10.2022




### FACILITY FOR PRACTICE CULTURAL ACTICITY





### STREET PLAY ACTIVITY





















### PARTICIPATION IN INTER UNIVERSITY INDRDHANUSHYA CULTURAL ACTIVITY COPMETATION 5 to 9 Nov 2023






Mahatma Phule Agricultural University, Rahuri (Maharashtra) organized 'INDADHANUSHYA' Cultural Festival

Ku. Saloni Aadwkar participated in team of Shivaji University, Kolhapur

### PARTICIPATION IN YUVA MAAHOTSAV CULTURAL ACTIVITY ORGANISED BY SHIVAJI UNIVERSITY, KOLHAPUR

16-18 Oct 2022





Performance of college students in 'Youth Festival' organized by Shivaji University, Kolhapur

### PARTICIPATION IN YUVA MAAHOTSAV CULTURAL ACTIVITY ORGANISED BY SHIVAJI UNIVERSITY, KOLHAPUR

### **Performance in University level Competition**

14/10/2022





Performance of college students in 'Youth Festival' organized by Shivaji University, Kolhapur

### **Performance in University level Competition**





Performance of college students in 'Youth Festival' organized by Shivaji University, Kolhapur

### Yoga and Meditiion Facilities

### YOGA AND MEDITIION CENTRE








### NTERNATIONAL YOGA DAY CELEBARATION







### Yoga



#### SURYANAMASKAR



Powai Naka DGCC, Powai Naka, Satara, Maharashtra 415001, India

Latitude 17.68502594° Local 10:05:15 AM GMT 04:35:15 AM

Longitude **74.01427065°** Altitude 694.19 meters Wednesday, 20-10-2021




### SURYANAMASKAR





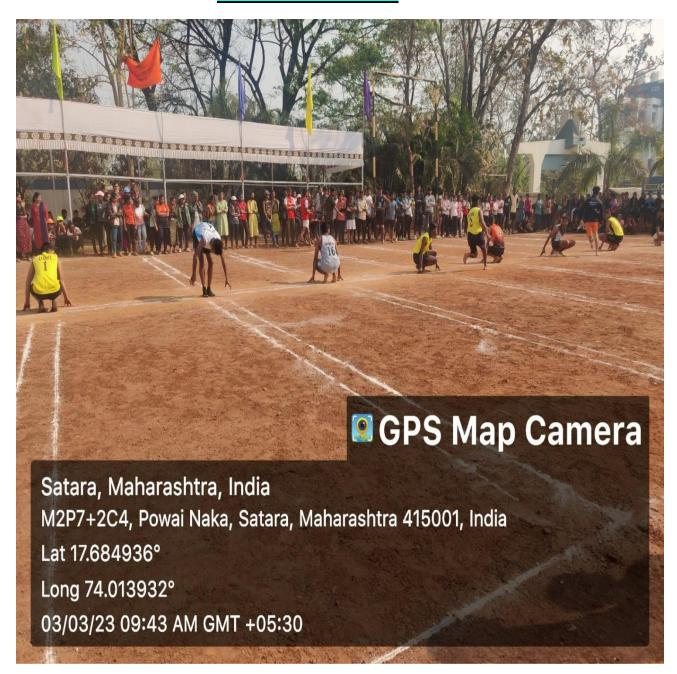
## FACILITIES FOR GAMES AND SPORT

### **OUTDDOR GAMES-GROUNDS**



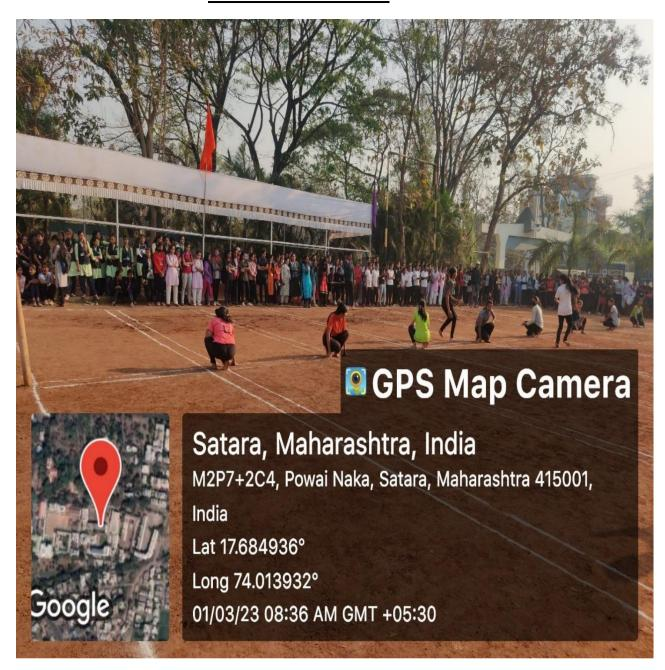


### KHO-KHO GROUND





### KHO-KHO GROUND



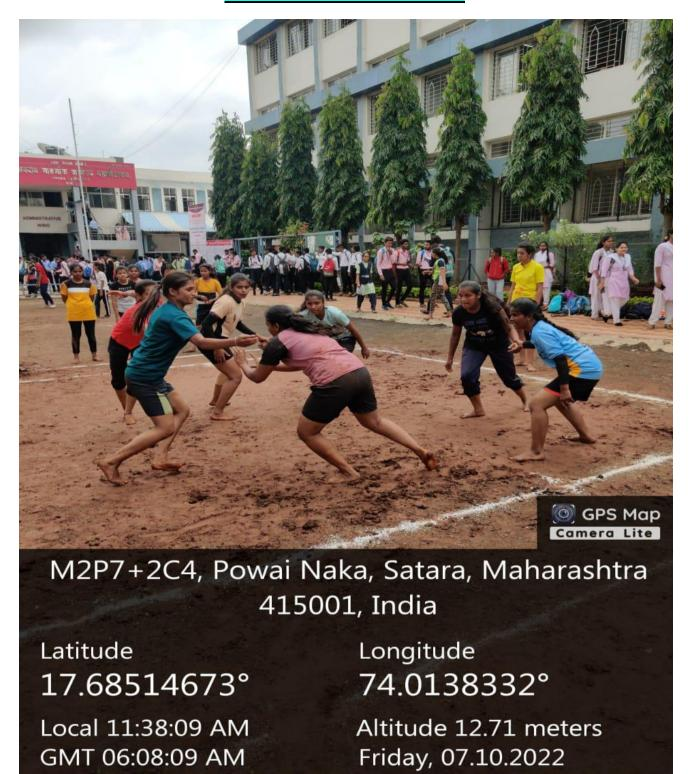


### KABADDI GROUND-BOYS





### KABADDI GROUND-GIRLS





### **BASKET-BALL GROUND**



M2P7+2C4, Powai Naka, Satara, Maharashtra 415001, India

Latitude

17.68516665°

Local 11:42:17 AM GMT 06:12:17 AM Longitude

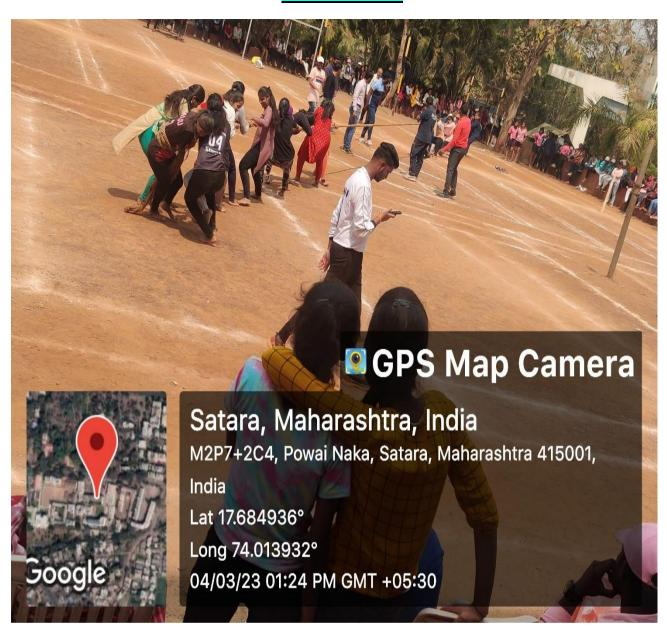
74.01375499°

Altitude 12.71 meters

Friday, 07.10.2022



### **TUG OF WAR**







Satara, Maharashtra, India M2P7+2C4, Powai Naka, Satara, Maharashtra 415001, India Lat 17.684936°

Long 74.013932°

01/03/23 11:22 AM GMT +05:30










#### ROPE MALLA-KHAMB





#### ROPE MALLA-KHAMB






#### **Vallyball**





## **Facilities for Indoor Games**

## **CHESS**





#### **TABLE-TANIS**









# **GYMNASIUM**

#### **GYMNASIUM**





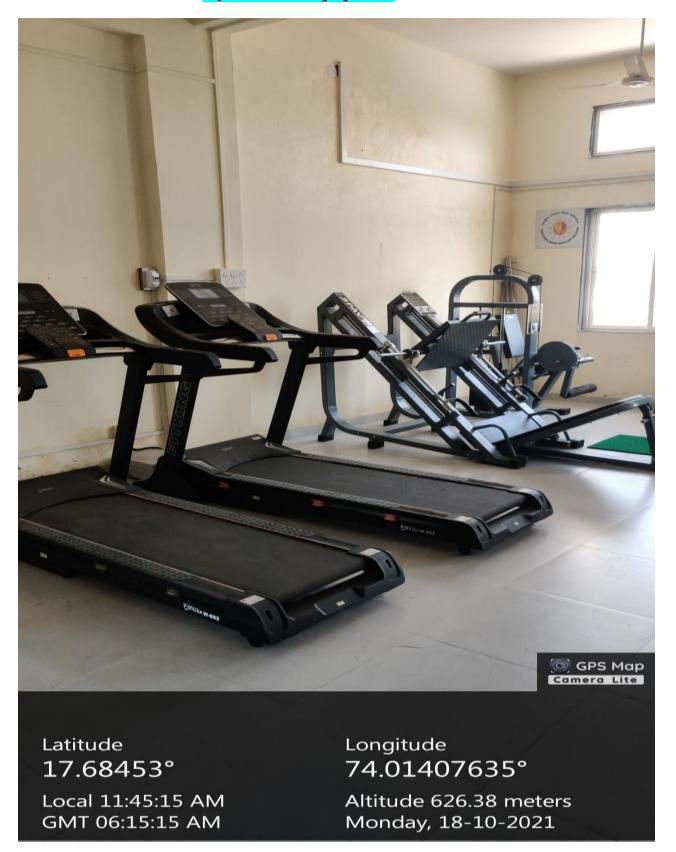
# **Gymnasium Equipment**



Latitude 17.68453146° Local 11:45:07 AM GMT 06:15:07 AM Longitude 74.01407761° Altitude 626.3 meters Monday, 18-10-2021




## **Gymnasium Equipment**





## **Gymnasium Equipment**






# Auditorium

# Sou. Laxmibai Bhaurao Patil Auditorium





#### **AUDITORIUM**





#### **AUDITORIUM**





#### **AUDITORIUM-STAGE**





#### **AUDITORIUM-SEATING ARRENGMENT**





#### **AUDITORIUM-SEATING ARRENGMENT**





## **AUDITORIUM-AUDIO SYSTEM**

